European Network on New Sensing Technologies for Air Pollution Control and Environmental Sustainability - *EuNetAir*

COST Action TD1105

WGs and MC Meeting at ISTANBUL, 3-5 December 2014

SENSEable Cities



senseable city lab:.::



Dr. Marguerite Nyhan

Keynote speaker

Fulbright – EPA Scholar for Climate Change & Sustainable Environment

SENSEable City Laboratory,

Massachusetts Institute of Technology, Cambridge, USA

Singapore-MIT Alliance for Research & Technology, Singapore



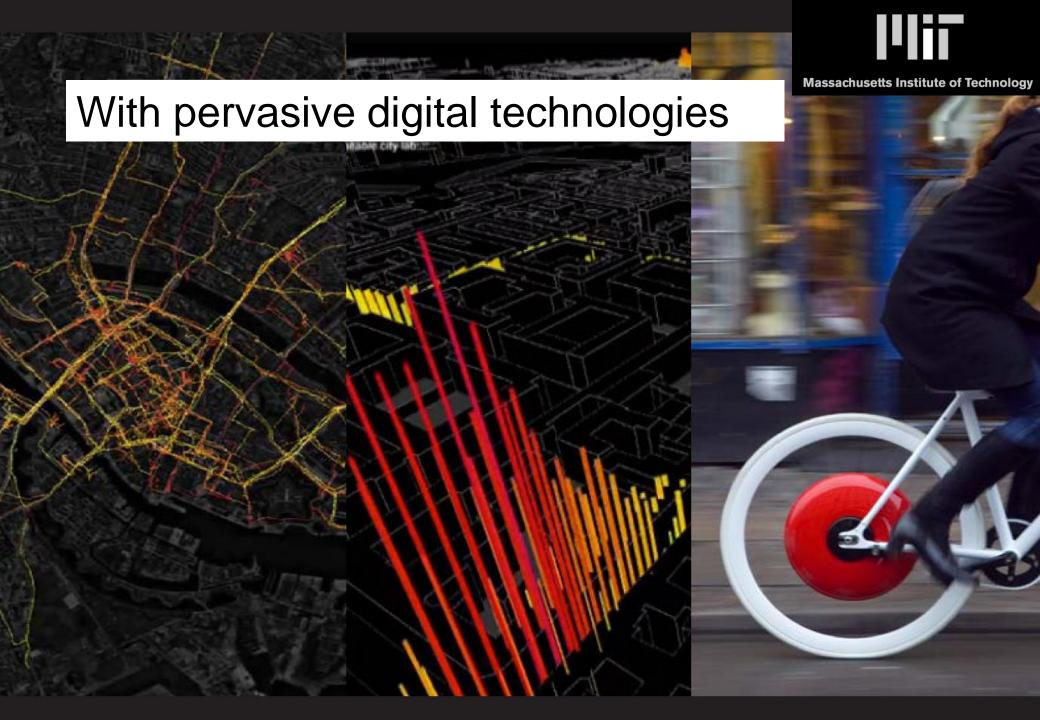





3.2 million premature deaths worldwide due to air pollution in 2010.













AIR QUALITY + PEOPLE

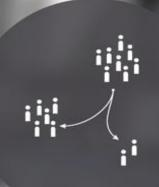
PM 2.5 03

SO₂ NO₂

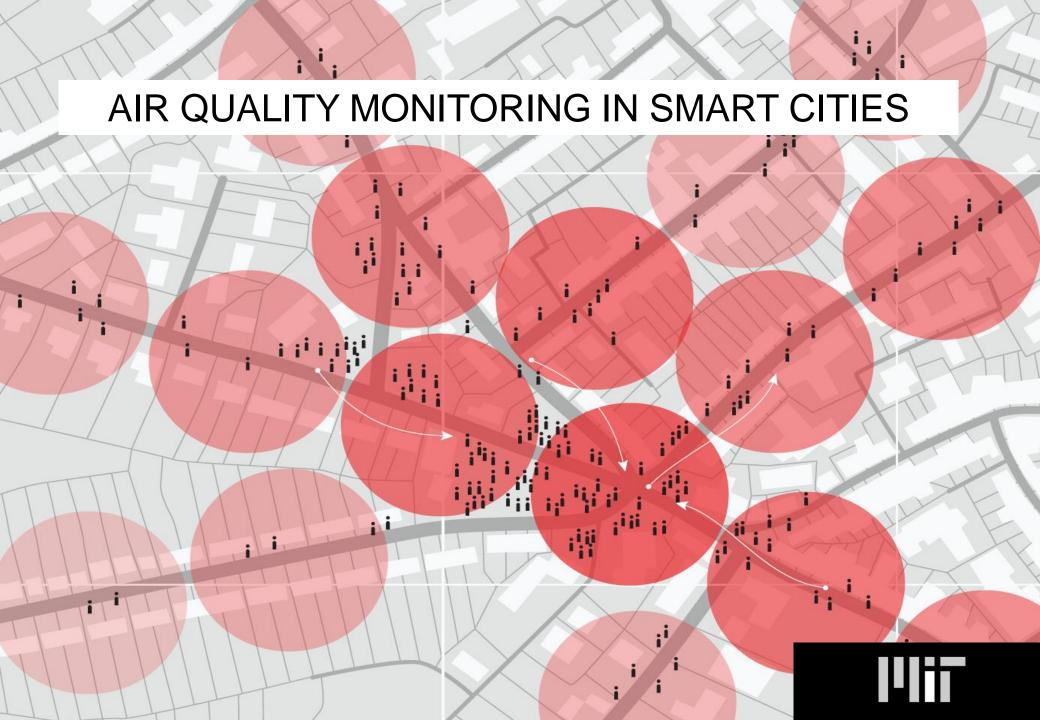
air quality



population density



crowd dynamics



The CLAIRITY network



Engineering Department, MIT. See clairity.mit.edu






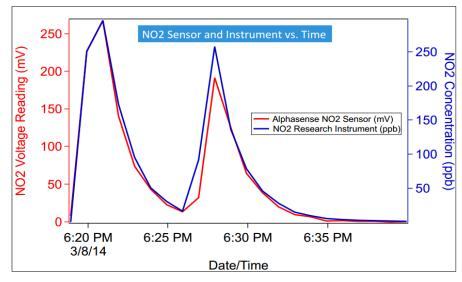
Building the CLAIRITY network




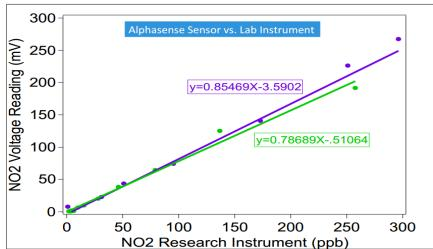


Challenges + future considerations










Content and images courtesy of the Civil & Environmental Engineering Department, MIT. See clairity.mit.edu




THE COPENHAGEN WHEEL









Communication of data - URBAN DASHBOARDS





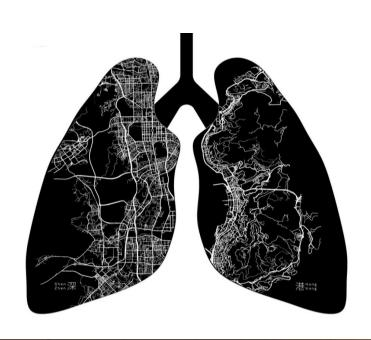
Communicating urban data—web graphics





ONE COUNTRY TWO LUNGS





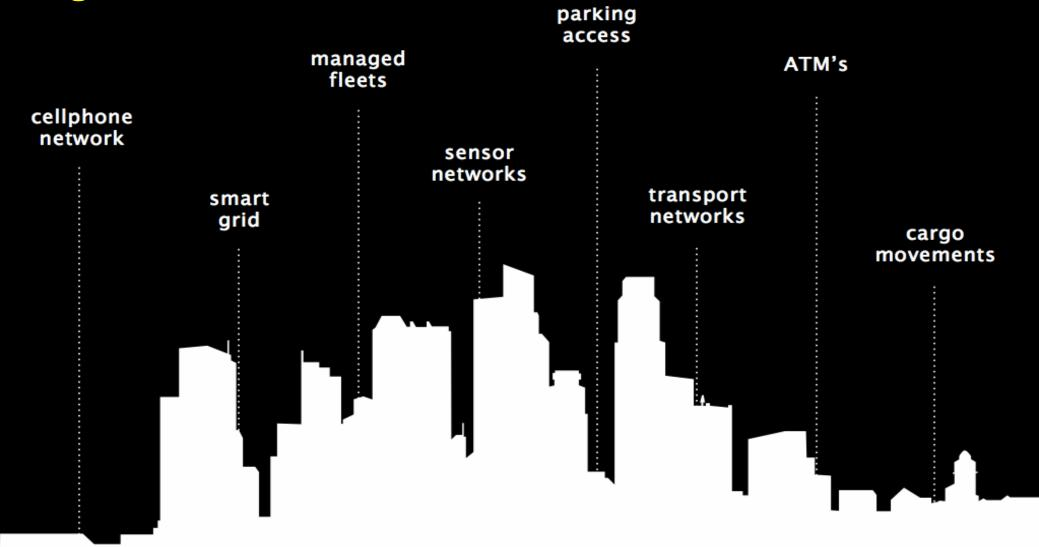


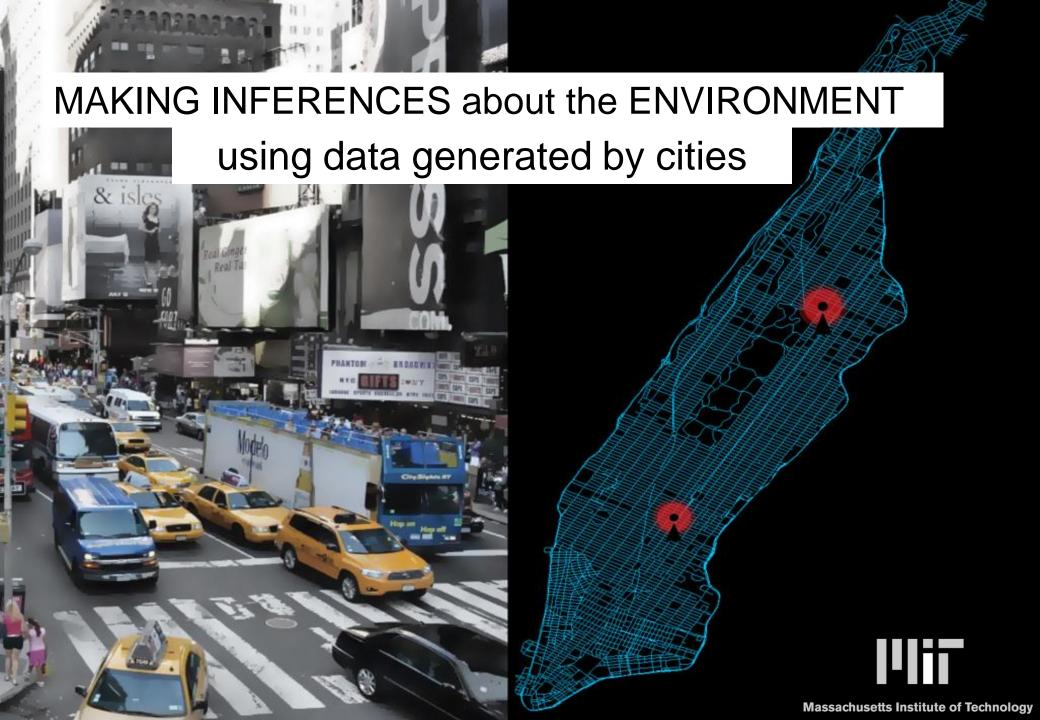







enormous amounts of data generated in our cities

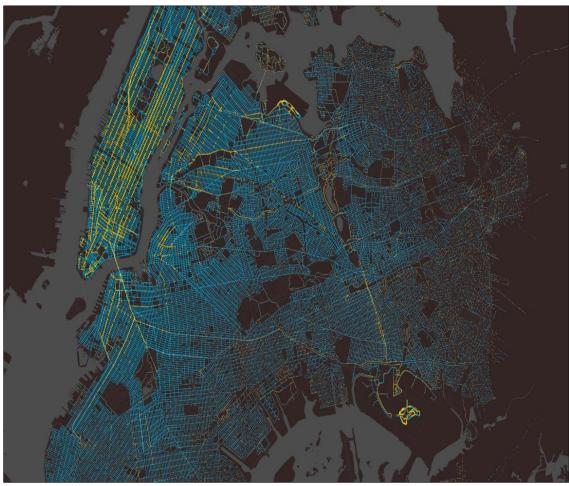







Urban data and air pollution

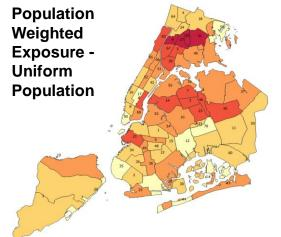


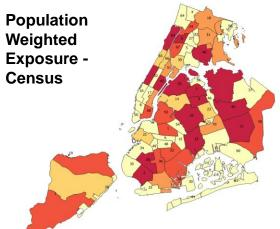


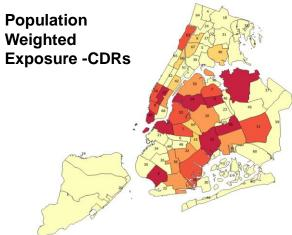
Population exposure to air pollution -NYC







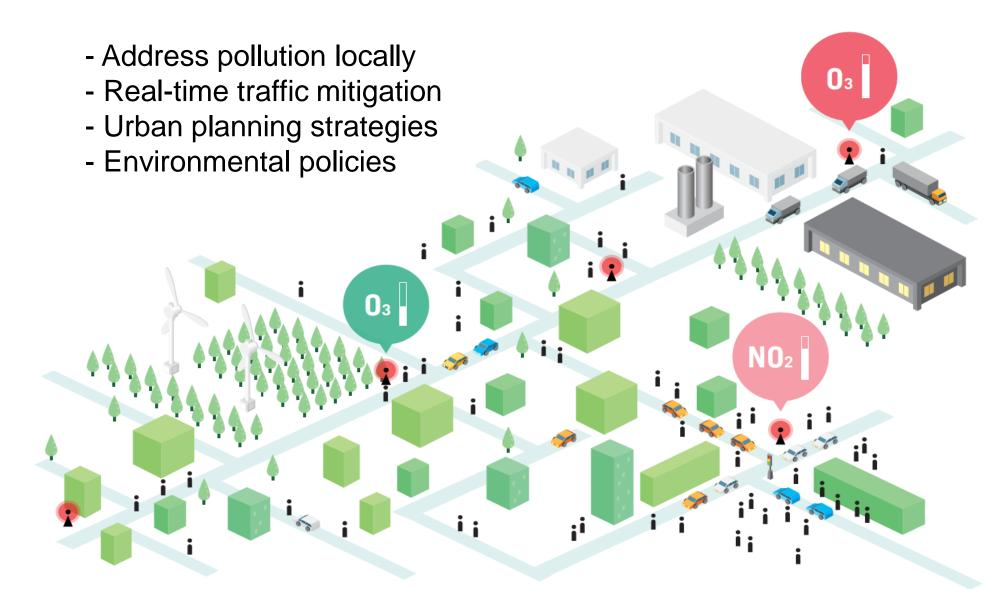








Benefit for the city





To summarise

- Urbanisation increased population exposure to air pollution global health concern.
- Real need for air quality information in high spatial and temporal resolution, and networks of air quality sensors are the solution here.
- More research sensor accuracy over time, and network resilience.
- Urban dashboards offer opportunities for engaging graphical displays of city data including from air quality sensors.
- Air quality data from networks of sensors need to be understood in the context of other types of urban data.
- This will help to ascertain the main local drivers of air pollution.
- Where people and pollution overlap prioritisation.
- Optimal implementation of air pollution intervention strategies for the protection of human health.
- New metrics for environmental regulation!
- More research needs to be conducted which emphasises how population exposure to air pollution can be reduced in cities using fine-grained air quality data from networks of sensors.



Acknowledgements:

Professor Carlo Ratti, Director, SENSEable City Lab, MIT

Professor Rex Britter, SENSEable City Lab, MIT

CLAIRITY network: The Civil & Environmental Engineering Department, MIT

Course 1.013 Faculty/Instructors: Dr. Eben Cross, Professor Jesse Kroll & Professor Colette Heald

The students of Course 1.013 for their tremendous efforts on implementing the CLAIRITY project



Dr. Marguerite Nyhan

Fulbright – EPA Scholar for Climate Change & Sustainable Environment

SENSEable City Laboratory,

Massachusetts Institute of Technology, Cambridge, USA Singapore-MIT Alliance for Research & Technology, Singapore

Email: mnyhan@mit.edu

